THE CORPORATION OF THE TOWNSHIP OF NORTH GLENGARRY

Regular Meeting of Council

Monday June 10, 2019 at 7:00 p.m. – Council Chambers 102 Derby Street West, Alexandria, Ontario K0C 1A0

Draft Agenda

THE MEETING WILL OPEN WITH THE CANADIAN NATIONAL ANTHEM

- 1. CALL TO ORDER
- 2. DECLARATIONS OF PECUNIARY INTEREST
- 3. ACCEPT THE AGENDA (Additions/Deletions) (Carma)
- 4. ADOPTION OF PREVIOUS MINUTES (Jacques)
 - a) Regular Meeting of Council May 27, 2019
- 5. DELEGATION(S)
- 6. STAFF REPORTS

CAO/Clerk's Department

- a) By-law 22-2019 Appoint North Glengarry Fire Chief (Brenda)
- b) Ontario Trillium Fund (Jeff)

Community Services Department

- c) Municipal Register 2655 Wylie Road North, Glen Robertson ON (Johanne)
- d) Municipal Register 72 Kenyon Street West, Alexandria ON (Carma)

Planning/Building & By-law Enforcement Department

- e) Zoning Amendment By-law Z-01-2019 (Jacques)
- f) Zoning Amendment By-law Z-04-2019 (Brenda)
- 7. UNFINISHED BUSINESS
- 8. CONSENT AGENDA
- 9. NEW BUSINESS
- 10. NOTICE OF MOTION

Next Regular Public Meeting of Council

Monday June 24th, 2019 at 7:00 p.m. at the Centre Sandfield Centre, 102 Derby Street West, Alexandria, Ontario.

Note: Meeting are subject to change or cancellation.

- 11. QUESTION PERIOD (limit of one question per person and subsequent question will be at the discretion of the Mayor/Chair).
- 12. CLOSED SESSION BUSINESS

Taxation Discrepancies corrections (as this matter deals with advice that is subject to solicitorclient privilege, including communications necessary for that purpose they may be discussed in closed session under sections 239 (2)(f) of the *Ontario Municipal Act*);

And adopt the minutes of the Municipal Council Closed Session meeting of May 27, 2019

13. CONFIRMING BY-LAW

- a) By-law 23 -2019 (Michel)
- 14. ADJOURN (Johanne)

CALL TO ORDER

DECLARATIONS OF PECUNIARY INTEREST

ACCEPT THE AGENDA

CORPORATION OF THE TOWNSHIP OF NORTH GLENGARRY

| RESOLUTION | ON # | | DATI | E: June 10, 2019 |
|---|--|----------|---------------------|--------------------------|
| MOVED BY | ': | | | |
| SECONDED | BY: | | | |
| | ouncil of the Tow ouncil on Monda | | lengarry accepts th | ne agenda of the Regular |
| | Carried | Defeated | Defer | red |
| | | M. | AYOR / DEPUTY | Y MAYOR |
| | | | YEA | NEA |
| Councillor: Councillor: Councillor: Councillor: Councillor: | or: Carma Willi Jacques Massie Brenda Noble Jeff Manley Michel Depratto Johanne Wensinl ie MacDonald | | | |
| Section 3 | | | | |

ADOPTION OF PREVIOUS MINUTES

CORPORATION OF THE TOWNSHIP OF NORTH GLENGARRY

| RESOLUTION # | | DATE: Ju | ne 10, 2019 |
|---|------------------|--------------------|-------------|
| MOVED BY: | | | |
| SECONDED BY: | | | |
| THAT the minutes of the following | meetings be adop | ted as circulated. | |
| Regular Meeting of C | Council – May 27 | , 2019 | |
| Carried | Defeated | Deferred | |
| | | | |
| | MAYO | R / DEPUTY MA | AYOR |
| | | YEA | NEA |
| Deputy Mayor: Carma Williams Councillor: Jacques Massie | | | |
| Councillor: Brenda Noble | | | |
| Councillor: Jeff Manley | | | |
| Councillor: Michel Depratto | | | |
| Councillor: Johanne Wensink Mayor: Jamie MacDonald | | | |
| wayor. Jamie wacioman | | | |

Section 4

THE CORPORATION OF THE TOWNSHIP OF NORTH GLENGARRY

REGULAR MEETING OF COUNCIL

Monday May 27, 2019 at 7:00 p.m. – Council Chambers 102 Derby Street West, Alexandria, On K0C 1A0

A Regular meeting of the Municipal Council was held on May 27, 2019 at 7:00 p.m., with Mayor Jamie MacDonald presiding.

PRESENT: Deputy Mayor – Carma Williams

Councillor at Large – Jacques Massie Councillor (Lochiel Ward) – Brenda Noble Councillor (Kenyon Ward) – Jeff Manley

Councillor (Alexandria Ward) – Michel Depratto Councillor (Maxville Ward) – Johanne Wensink

ALSO PRESENT: CAO/Clerk - Sarah Huskinson

Deputy Clerk - Lise Lavigne

Administrative Assistant – Jena Doonan

Treasurer/ Director of Finance - Kimberley Champigny

Planning/Building & By-law Enforcement Manager – Jacob Rhéaume

Acting Public Works Manager – Dave Malcolm Director of Community Services – Anne Leduc

- CALL TO ORDER
- DECLARATIONS OF PECUNIARY INTEREST
- ACCEPT THE AGENDA (Additions/Deletions)

Resolution No. 1

Moved by: Jacques Massie

Seconded by: Jeff Manley

That the Council of the Township of North Glengarry accepts the agenda of the Regular Meeting of Council on Monday May 27, 2019 as amended.

Carried

Addition to the Agenda

6 Water Reserve

Deletion to the Agenda

6(e) Maxville Water Project Additional Work

4. ADOPTION OF PREVIOUS MINUTES

Resolution No. 2

Moved by: Carma Williams

Seconded by: Michel Depratto

THAT the minutes of the following meetings be adopted as circulated.

Special Meeting of Council – May 13, 2019 Regular Meeting of Council – May 13, 2019 Committee of the Whole Meeting – May 22, 2019

Carried

DELEGATIONS

STAFF REPORTS

CAO/Clerk's Department

a) By-law 20-2019 - Purchase of 28 Kenyon St E.

Resolution No. 3

Moved by: Johanne Wensink

Seconded by: Jeff Manley

THAT the Council of the Township of North Glengarry receives Staff Report No. AD-2019-12;

And THAT the Council of the Township of North Glengarry authorizes the Mayor and Clerk to enter into an offer to sell agreement of purchase and sale with The Alexandria Columbus Club Incorporated.

AND THAT Council adopt by-law 20-2019, being a by-law to sell/ agreement of purchase and sale with The Alexandria Columbus Club Incorporated in partnership with The Township of South Glengarry for the property having the municipal address 28 Kenyon Street East, Alexandria in the Township of North Glengarry;

AND THAT by-law 20-2019 be read a first, second and third time and enacted in Open Council this 27th day of May, 2019.

Carried

Treasury Department

b) Supplemental Unemployment Benefit Plan (SUB)

Resolution No. 4

Moved by: Brenda Noble

Seconded by: Michel Depratto

That the Council of the Township of North Glengarry adopts the Supplemental Unemployment Benefit Plan for the period of June 28, 2019 to June 27, 2024.

Carried

Water Reserve

Resolution No. 5

Moved by: Carma Williams

Seconded by: Michel Depratto

THAT the Council of the Township of North Glengarry approve a transfer from the Water Reserve in the amount of \$70,000 to fund the rehabilitation and line 110m of aqueduct between 321 Main Street North and 301 county Road 34.

Carried

Planning/Building & By-law Enforcement Department

c) By-law 18-2019 - Poundkeeper

Resolution No. 6

Moved by: Jeff Manley

Seconded by: Johanne Wensink

That the Council of the Township of North Glengarry adopts by-law 18-2019 to appoint a Poundkeeper, establish the duties of the Poundkeeper and recovery of costs for services; and

That by-law 18-2019 be read a first, second, third time in enacted in Open Council this 27 day of May, 2019.

Carried

d) By-law 19-2019 - Clean Yard by-law

Resolution No. 7

Moved by: Michel Depratto

Seconded by: Carma Williams

That the Council of the Township of North Glengarry adopts by-law 19-2019 to provide for the maintenance of land in a clean and clear condition; and

That By-law 19-2019 be read a first, second, third time and enacted in Open Council this 27 day of May, 2019.

Carried

7. UNFINISHED BUSINESS

8. CONSENT AGENDA

CAO/Clerk 2019 Workplan
Community Services 2019 Workplan
Treasurer 2019 Workplan
Planning/Building & By-law Enforcement 2019 Workplan
Fire 2019 Workplan
Public Works 2019 Workplan
Public Meeting Minutes – February 11, 2019
Planning Committee Minutes – February 11, 2019

Resolution No. 8

Moved by: Johanne Wensink

Seconded by: Jeff Manley

THAT the Council of the Township of North Glengarry received the reports, Public and Planning Minutes from the consent agenda for information purposes only.

Carried

NEW BUSINESS

- 10. NOTICE OF MOTION Next Meeting of Council, June 10, 2019
- 11. QUESTION PERIOD

12. CLOSED SESSION BUSINESS

Resolution No. 9

Moved by: Jeff Manley Seconded by: Jacques Massie

Proceed "In Closed Session",

Identifiable Individual (as this matter deals with personal matters about an identifiable individual, including municipal or local board employees they may be discussed in closed session under sections 239 (2)(b) of the *Ontario Municipal Act*);

Potential litigation (as this matter deals with litigation or potential litigation, including matters before administrative tribunals affecting the municipality or local board they may be discussed in closed session under sections 239 (2)(e) of the *Ontario Municipal Act*);

And adopt the minutes of the Municipal Council Closed Session meeting of May 13, 2019

Carried

Resolution No. 10

Moved by: Jacques Massie Seconded by: Jeff Manley

That we return to the Regular Meeting of Council at 8:21 p.m.

Carried

CONFIRMING BY-LAW

a) By-law 21-2019

Resolution No. 11

Moved by: Jeff Manley Seconded by: Johanne Wensink

That the Council of the Township of North Glengarry receive By-law 21-2019; and

That Council adopt by-law 21-2019 being a by-law to adopt, confirm and ratify matters dealt with by Resolution and that By-law 21-2019 be read a first, second, third time and enacted in Open Council this 27 day of May, 2019.

Carried

14. ADJOURN

Resolution No. 13

Moved by: Michel Depratto Seconded by: Carma Williams

There being no further business to discuss, the meeting was adjourned at 8:25 p.m.

Carried

CAO/Clerk/ Deputy Clerk Mayor / Deputy Mayor

DELEGATIONS

STAFF REPORTS

CORPORATION OF THE TOWNSHIP OF NORTH GLENGARRY

| RESOLUTION # | | DATE: . | June 10, 2019 |
|---|----------------------|--------------------------------------|--|
| MOVED BY: | | | |
| SECONDED BY: | <u> </u> | | |
| That by-law 22-2019 being a by-law Fire Department and that by-law be Council this 10 th day of June, 2019. | read a first, second | Chief for the No and third time a | rth Glengarry Volunteer and enacted in Open |
| Carried | Defeated | Deferred | |
| | MAYOR | DEPUTY MA | AYOR |
| Deputy Mayor: Carma Williams Councillor: Jacques Massie Councillor: Brenda Noble Councillor: Jeff Manley Councillor: Michel Depratto Councillor: Johanne Wensink Mayor: Jamie MacDonald | | YEA | NEA |

Section 6 Item a

THE CORPORATION OF THE TOWNSHIP OF NORTH GLENGARRY

BY-LAW No. 22-2019

BEING a by-law to appoint a Fire Chief for the North Glengarry Fire Department.

WHEREAS Section 11(2) of the Municipal Act R.S.O. 2001 as amended enables Municipalities to pass by-law respecting the health, safety and well-being of persons;

AND WHEREAS Section 6(1) of the Fire Prevention and Protection Act, 1997 provides that the Council of a Municipality shall appoint a Fire Chief for the Fire Department;

AND WHEREAS the Corporation of the Township North Glengarry wishes to appoint Fire Chief for the North Glengarry Fire Department;

NOW THEREFORE the Corporation of the Township of North Glengarry enacts as follows:

- 1. THAT Matthew Roy be, and he is, hereby appointed Fire Chief of the North Glengarry Fire Department as of the 10th day of June 2019.
- 2. THAT By-law 43-2016 is hereby repealed in its entirety.


READ a first, second and third time and enacted in open Council, this 10th day of June 2019.

| CAO/Clerk / Deputy Clerk | Mayor / Deputy Mayor |
|--|--|
| I, hereby certify this to be a true copy o force and effect. | f By-law No. 22-2019 and that such by-law is in full |
| Date Certified | CAO/Clerk / Deputy Clerk |

CORPORATION OF THE TOWNSHIP OF NORTH GLENGARRY

| RESOLUTION # | | DATE: . | June 10, 2019 |
|---|--------------------|-------------------|--|
| MOVED BY: | ··· | | |
| SECONDED BY: | | | |
| THAT the Council of the Township | p of North Glengar | ry receives Staff | Report No. AD-2019-12; |
| And THAT the Council of the Tow Officer/ Clerk to apply for funding Glengarry County Archives and the | ng with the Ontar | io Trillium Fund | es the Chief Administrative I in collaboration with the |
| Carried | Defeated | Deferred | |
| | | | |
| | MAYO | R / DEPUTY MA | AYOR |
| Danista Massaur Causa William | | YEA | NEA |
| Deputy Mayor: Carma Williams Councillor: Jacques Massie | | | |
| Councillor: Brenda Noble | | | |
| Councillor: Jeff Manley Councillor: Michel Depratto | | | |
| Councillor: Johanne Wensink | | | |
| Mayor: Jamie MacDonald | | | |
| | | | |

Section 6 Item b



STAFF REPORT TO COUNCIL

Report No: AD-2019-13

June 10, 2019

From: Sarah Huskinson - Chief Administrative Officer/ Clerk

RE: Ontario Trillium Fund

Recommended Motion:

THAT the Council of the Township of North Glengarry receives Staff Report No. AD-2019-12;

And THAT the Council of the Township of North Glengarry authorizes the Chief Administrative Officer/ Clerk to apply for funding with the Ontario Trillium Fund in collaboration with the Glengarry County Archives and the Township of South Glengarry.

Background / Analysis:

Council approved the purchase of the property located at 28 Kenyon in Alexandria in partnership with the Township of South Glengarry for the purposes of housing the Glengarry County Archives. As part of the overall funding of the archives building project, a grant from the Ontario Trillium Fund was expected. However, it was determined in consultation with OTF that the County Archives are not an approved applicant and if an application was to be submitted, it would need to be from one of the partner municipalities. Since South Glengarry was planning on applying in 2019 and North Glengarry was not, it was decided that North Glengarry would be the primary applicant and the archives and South Glengarry be collaborative partners.

If approved by Council, the application will be drafted by the County Archives, through Allan MacDonald, and submitted by the CAO/Clerk of the Township of North Glengarry. The deadline for the application is June 12th. There are no direct costs to either Township in association with this application.

A collaborative agreement with North Glengarry, the County Archives and South Glengarry will also be drafted and circulated to all parties. This collaborative agreement is required for the application and was already planned to be drafted for the archives building project.

Alternatives:

Option 1: THAT Council authorizes the Chief Administrative Officer/ Clerk to apply for funding with the Ontario Trillium Fund in collaboration with the Glengarry County Archives and the Township of South Glengarry.

Option 2: THAT Council does not authorize the Chief Administrative Officer/ Clerk to apply for funding with the Ontario Trillium Fund in collaboration with the Glengarry County Archives and the Township of South Glengarry.

Financial Implications:

None.

Attachments & Relevant Legislation:

None.

Others Consulted:


Allan MacDonald – Archivist – Glengarry County Archives Kelli Campeau – Clerk – South Glengarry

Signed by Sarah Huskinson Chief Administrative Officer/ Clerk

CORPORATION OF THE TOWNSHIP OF NORTH GLENGARRY

| DATE: | DATE: June 10, 2019 | | |
|-----------------|--|--|--|
| | | | |
| | | | |
| CS 2019-17; and | | | |
| | ie Road North, Glen Robertson ittee, to the Municipal Register est. | | |
| eated Deferre | ed — | | |
| MAYOR / DEPUTY | MAYOR | | |
| YEA | NEA | | |
| | CS 2019-17; and perty located at 2655 Wyl lture and Heritage Commercitage value and/or interese eated Deferred MAYOR / DEPUTY | | |

Section 6 Item c



STAFF REPORT TO COUNCIL

Report No: CS-2019-17

June 10, 2019

From: Anne Leduc - Director of Community Services

RE: Listing of the non-designated property located at 2655 Wylie Road North, Glen

Robertson on the Municipal Register

Recommended Motion:

THAT Council receives Staff Report No. CS 2019-17; and

THAT Council directs staff to add the property located at 2655 Wylie Road North, Glen Robertson Ontario, as recommended by the Arts, Culture and Heritage Committee, to the Municipal Register as a non-designated property of cultural heritage value and/or interest.

Background / Analysis:

The Arts, Culture and Heritage Committee has received a request from the owner of the property located at 2655 Wylie Road North, Glen Robertson to list this non-designated property on the Township's Municipal Register.

The Township's Community Improvement Plan (CIP), pursuant to Phase III: Commercial fringe areas, Industrial zones, and identified buildings of significant heritage interest, came into force on January 1, 2019. The goal of Phase III is to beautify the commercial fringe areas that service the Township, to encourage the physical enhancement of the industrial park, and to preserve and restore residential and non-residential buildings that have been identified in the North Glengarry Heritage Register as being of important heritage significance to the region.

Owners of properties such as the one located at 2655 Wylie Road North, Glen Robertson, can elect to undergo an evaluation process overseen by the Arts, Culture and Heritage Committee, that will assess if their property meets the criteria to be listed on the Municipal Register.

Acceptance for listing would in turn allow the property owner to apply for CIP funding. Listing the property on the Municipal Register does not automatically guarantee access to CIP funding. As per all requests to the CIP program, applicants must meet all program requirements, including an evaluation by the Arts, Culture and Heritage

Committee who will in turn recommend (or not) that Council approves funding for the property.

After review of the Request for Listing Form for 2655 Wylie Road North, Glen Robertson, the Arts, Culture and Heritage Committee recommends that Council approves the listing of 2655 Wylie Road North, Glen Robertson, as a non-designated property on the Township's Municipal Register.

Alternatives:

Option 1 – Recommended – That Council approves the listing of the property as a non-designated property on the Municipal Register.

Or

Option 2 – Not recommended – That Council not approve the listing of this property on the Municipal Register.

Financial Implications:

There are no costs associated with the listing of non-designated properties on the Township's Municipal Register.

Attachments & Relevant Legislation:

Request for Listing Form – 2655 Wylie Road North, Glen Robertson

Others consulted:

Signed by Sarah Huskinson - CAO / Clerk



Request for Listing

Municipal Heritage Register

| Applicant Information: filled on behalf of Property owner, WD Douglass (POA was provided) | | | | | |
|---|--|---|--|------------------------|--|
| Last name Douglass | | First name Larissa Claire | | | |
| Street address 2655 Wylie Road North, | | Unit number | Lot/Concession Lot 13, Conc. 4, Lochiel Township | | |
| Municipality Glen Robertson | | Province ON | | Postal code K0B 1E0 | |
| Telephone number 613 -874-2241 | | Cell number 613-360-1693 | | | |
| E-mail Count.theways@gmail.com | | | | | |
| Property Information | | | | | |
| Building/Site name Douglass Farm | | Roll number (as per tax bill) 016 00965 000 0000 | | | |
| Civic address 2655 Wylie Road | | Unit number | Lot/Concession Lot 13, Conc. 4, Lochiel Township | | |
| Municipality North Glengarry Township | | Province ON | | Postal code K0B 1E0 | |
| Site Type □ Commercial □ Residential □ Residential □ Ecclesiastical | | ☐ Agricultural | | | |
| Heritage Value Checklist | | | | | |
| Age: Was built before the 1940s | | If known, please specify the construction date: Circa 1918 | | | |
| 2. <u>Visually apparent features:</u> ☑ Contains historical materials and cladding ☑ Contains historical architectural elements ☑ Contains other period identifying features | | If known, please specify the name(s) of associated architects/builders: *One of the four buildings on the property was probably built by Oliver Brunet. | | | |
| 3. Historical importance to community: □ Associated with a theme, event, belief, person, activity, organization, or institution □ Defines, maintains, or supports the character of an area | | Please specify the associated theme, event, belief, person, activity, organization, institution, or area, where applicable: | | | |

Historic Building 1: The Log Barn

Location from 1918 to present: Front yard, 2655 Wylie Road, North Glengarry Township

The building referred to as "The Log Barn" is located on a 50-acre property owned by William Donald Douglass. This is the southwest quarter of the original Lot 13, Concession 4 of Lochiel Township, which was 200 acres spanning the north and south of Glen Sandfield Road, and now bounded on the western side by Wylie Road and on the southern side by Menard Road.

Mr. Douglass bought the property with his wife, Carol Natalia Douglass, from Henri Brunet on September 20, 1973 for \$9500; the Ontario Land Registry registration number for the sale is 28612. (See: https://www.onland.ca/ui/14/books/48821/viewer/289018408?page=103) The property has one residential home and three historic buildings: the log barn; the pig pen; and a very large barn, which stands south of the property's two log buildings and dates from the 1920s.

Visual Description (including information on style, major exterior features, environment, and condition)

This is a hand-squared log structure, one storey high, with an attic that was originally inhabited by the Brunet family as a second storey (sleeping quarters) under the roof. The logs are sealed with chinking. The original roof has been replaced with a tin roof. The internal walls are whitewashed. The internal floor is currently cement. The original internal beams and historic wood framing of the ground floor ceiling, attic floor, and roof are still present, but have been concealed by a dropped ceiling. The building has two long windows, in the east and south walls. It has three doors, in the east, north, and south walls. Approx. measurement of building: 16 feet long by 11 feet wide.

Brief Historical Summary (additional supporting documents can be attached to this form)

BUILDING DATE: circa 1918. This building, known by the current owner as the 'log barn,' can be dated as follows. After the Crown, the lot's first owner was Donald McDonald, who purchased 100 acres south of what is now Glen Sandfield Road, on November 19, 1823 (Ontario Land Registry registration number 1163). From that time until 1918, the property was in Scottish hands. The log barn is original to the property. It has never been moved. The Brunets told my father that their ancestors constructed the building. My father was also told by neighbours that the log barn was built in French style. The main characteristic to which they referred in order to determine this was the way the interlocks were formed at the corners of the building. The logs at their interlocking ends have fan-shaped dovetail joints, which are more stable than squared box joints. My father was told the latter box joint style was favoured by the Scots. I have not confirmed if the French farmers did indeed prefer this construction method. but have contacted Dunvegan Museum regarding people who can verify this detail and who possibly examine the building. To date the log barn, I matched the reported French style of the building to land registry records. Records confirm that this 50-acre lot changed from Scottish to French hands in 1918, after which it became a French-owned property for several decades. The first French owner of the west half of lot 13 was Isaie Sauvé Jr. in a bargain and sale, transferred from Alex B. McDonald on May 20, 1918 (Ontario Land Registry registration number 12153). The lot was shortly sold thereafter to Oliver Brunet on September 18, 1918 in a bargain and sale (Ontario Land Registry registration number 12221) and thereafter remained a Brunet until 1973, when it was property sold to the present owner. https://www.onland.ca/ui/14/books/48821/viewer/305860905?page=102)Given this and the remarks of the Brunets in the 1970s, it is likely that the log barn dates from the initial period of Brunet ownership, to house the family, and later their animals. I assume that the builder of the log barn was Oliver Brunet. The following passage confirms the progression of usage of log buildings as initial dwellings for settlers; after a house was constructed on a property, the log structures would be used as piggeries or cow barns. From the Tenth Annual Volume of the Glengarry Historical Society, 1970-1971:"The original shanty or log house which sheltered the family when they first arrived on their wild lot still remains but has degraded [sic] into a piggery; the more substantial log house ... became a chapel of ease to the stable or cowhouse; the glaring and staring bright red brick house is brought forward close upon the road that frame dwelling ... serves as a kitchen." (from: Edwin C. Guillet, Early Life in Upper Canada (Toronto: The Ontario Publishing Co., Ltd., 1933). 176). p. (source: http://glengarryhistory.ca/new/wp-content/uploads/GL7071N10r.pdf, internal page 19 (PDF page 20))The newsletter places the dates of log structures for Scottish settlers in an earlier period, circa 1830s-1850s. But when William Donald Douglass bought the property, the Brunets confirmed that they built the log barn while constructing their main wood house. The Brunet family originally slept upstairs in the log barn, in attic rooms. They had a wood stove on the main floor, although there is no sign of a hole for the stovepipe because east and west outer attic walls have been replaced. After the house was built, the family used the log barn for livestock. The Brunets' main house was probably built between the late 1920s and early 1940s: it was demolished between 1974 and 1977, and was replaced with the current house on the same site, built 1977 to 1980.

Character-defining Features (include any historical material, cladding, or architectural elements)

The building has hand-squared logs, with axe and adze marks clearly visible. By the 1970s, the log barn had a metal roof. But it may have had an earlier wood shingle roof. The log barn's outer attic wall boards, erected above the log walls to support the metal roof, had hav-mowtype doors for upper entry; the boards developed holes which the Brunets patched and decorated with dozens of Quebec and Ontario auto licence plates from the 1950s. William Donald Douglass removed these and unfortunately did not preserve them. In the 1970s, the log barn still bore signs of early human habitation: it had corn husk dolls nailed to the rafters. Whether these were toys for the Brunet girls or not, my parents were told that the girls placed the dolls there as angelic talismans to protect and bless the building. These were woven into the shape of women wearing long dresses. The dolls resembled traditional Native American. specifically Iroquois design https://en.wikipedia.org/wiki/Corn husk_doll#/media/File:Corn husk_doll.jpg).There is one horse shoe inserted in the end of one of the logs on the west side of the building. There is also an iron hook attached in the same area, presumably to tether animals.

Modifications to the Property

Between 1975 and 1998, Carol Natalia Douglass, half-owner of the property, ran the Canadian Registered kennel, Rionnageal Irish Wolfhounds, on the property. To accommodate kennel usage, Mrs. Douglass renovated and modified the log barn. From 1985 to 1989, a ceiling was built into the log barn, dropped below the original ceiling and below the supporting beams and rafters. I do not know if the corn husk dolls are still there and tacked to the rafters above the current dropped ceiling, or if they were removed during the 1980s' renovation. In addition, Mrs. Douglass put new tin on the roof; and new doors on the back and front original doorways on the north and south walls. She also added a door on the eastern wall. The eastern doorway may or may not have already been there. Natalia Douglass added a cement floor. She put in new windows, expanding the original window frames on the east and south walls of the building. New chinking was inserted inside and outside between the logs, with chicken wire inserted inside the chinking to keep the chinking in place. This technique has proven very successful, and the chinking up to 2019 remains in good condition. Two half-doors were added into the east and south sides of the building, to allow the Irish Wolfhounds to come and go from the log barn. Four compartments were built inside the building, using two-by-fours and chain link fencing. These provided shelter for the dogs during inclement weather. The dogs used the building only rarely, during storms. Thus, the interior of the building remained clean and in very good repair. Since Mrs. Douglass's death in 2000, the building was used only to house a few tools. At the time of 1980s' renovations, the attic was filled with insulation and straw bales, then sealed. The northwest part of the tin roof was bent by a fallen tree, circa 2010. By the 2010s, the attic sometimes housed raccoons; the animals ripped a little hole for entry near the roof damage. They also damaged the internal ceiling at the northwest corner. This damage, roof and ceiling, were repaired in 2017.

Present day photos





Building at far right is the "log barn" built circa 1918 by the Brunet family. The property was first settled by Donald McDonald, who purchased 100 acres of land on November 19, 1823.

Historic Building 2: "The Pig Pen"

Location from circa 1900 to 1981: Western corner of Wylie Road and Menard Road 'T' junction (formerly designated as top northeast corner, Lot 14, Concession 3, Lochiel Township)

The pig pen was saved from demolition at its original location (Lots 14 and 15, Concession 3 of Lochiel Township) in 1980 when Mr. Douglass purchased that neighbouring property. In 1981, he moved the pig pen to its current position in his front yard.

Location from 1981 to present: Front yard, 2655 Wylie Road, North Glengarry Township (formerly designated as Lot 13, Concession 4, Lochiel Township, western 50-acre portion of lot)

The present owner, William Donald Douglass, called this building the 'pig pen,' after he housed four pigs in the structure, circa 1981. It is now used to house lawn mowers and lawn tractors.

Visual Description (including information on style, major exterior features, environment, and condition)

This is a round log structure with many historical details. The logs are sealed with chinking. It has rough wooden window and door frames, with one door on the south-facing wall. There is original iron metal work hardware on doors and windows. Two horseshoes were stuck in the ends of logs for luck. It has two small windows (approx. size: 26" x 26") on the south-facing wall, and one small window (approx. size: 28" long and 18" high) on the north-facing wall. The roof is supported by rafters and was originally had lateral boards supporting a wood shingle covering. The roof rafters remain, but the outer roof is now replaced with tin. Approximate size of building: 9' wide by 11' long.

Brief Historical Summary (additional supporting documents can be attached to this form)

Simeon and Napoleon Seguin owned the original location of the building, starting June 6, 1899. when they purchased the property from James McDonald and wife (land registration number 7737). Between 1899 and January 21, 1908 the property belonged to the Seguin family. The building dates from this period. The land was sold in 1908 by Simeon Seguin to James J. McDonald (land registration number 9893). By the 1970s and 1980s, the original property on which the building was located was known locally as 'the Brown Farm,' because Edward Brown bought it on October 29, 1956 (land registration number 19103). William Donald Douglass and Carol Natalia Douglass brought the Brown Farm on November 19, 1980 (land registration number 49410). The building remained on the Brown Farm at Lot 14, Concession 3 of Lochiel Township until spring, 1981. It was then moved to its present location at 2655 Wylie Road. BUILDING DATE: circa 1900As with the other log building on his property, William Donald Douglass was told by neighbours that the pig pen was built in French style. The main characteristic to which they referred in order to determine this was the way the interlocks were formed at the corners of the building. The logs at their interlocking ends have fan-shaped dovetail joints, which are more stable than squared box joints. My father was told the latter box joint style was favoured by the Scots. I have contacted Dunvegan Museum to see if this detail is correct. To date the pig pen, I matched the reported French style of the building to land registry records (https://www.onland.ca/ui/14/books/48820/viewer/320413752?page=84). confirm that the north part of the Lot 14, Concession 3 of Lochiel Township, where the building was originally located, changed from Scottish (McDonald) to French (Seguin) hands on June 6, 1899, after which it became a French-owned property until 1908 (see land registration numbers 7737 and 9893). After 1908, the property was mainly Scottish or Irish-owned. I assume that Simeon and Napoleon Seguin built the pig pen. I cannot confirm if the building was always used as a barn, or if it was initially inhabited by the Seguins.


Character-defining Features (include any historical material, cladding, or architectural elements)


The building has three original rough wood window frames, with one big, east-facing side door and one south-facing normal-sized front door, spanned by two small square windows. It originally had a wood shingle roof, replaced with tin around 1982. See attached photo for a side view of the shingle roof, in 1981. The original wood framing and timbers for the roof remain, along with their original nails. These details are visible inside the structure. See attached photos. The hardware on the doors and windows is original, with handmade iron handles. The nails have square heads which look like they were made at a blacksmith's. The north-facing rectangular window has an outer rough screen (not dating to 1899-1908, possibly dating to the 1970s) which opens independently on the outside of the building, while an internal wooden shutter also opens and shuts independently. There are three iron loops driven into the bottom of the inside north wall to tie cows or horses to the wall. There are two iron horseshoes stuck into the ends of outer logs, for luck, a superstition to protect the structure.


Modifications to the Property

The big, east-facing side door was replaced with a plywood door in 1982. The building originally had a wood shingle roof, replaced with tin around 1982. The chinking was repaired in 1982, but requires replacement, as do some of the logs.

Please attach additional information to this form, including an indication of geographic location (e.g. maps, aerial photography), historical photographs, current photographs, and any other relevant historical information.










Image of "the pig pen" taken in 1981.



Writs

Property (/ui/property)

Documents (/ui/documents)

₩ (0 Items) (/ui/cart) Login / Register Support ➤ Français

Historical Books

Land Registry Office GLENGARRY (LRO 14) @ Change

(?) Help on this page

Historical Books (/ui/books) Menu

Abstract/Parcel Register Book

Return to Search Results

LOG BARN DATE Pgi

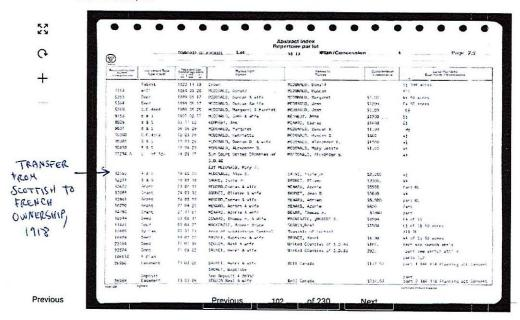
GLENGARRY (14), LOCHIEL, Book 70

CONCESSION 4

< Results

Abstract/Parcel Register Book, GLENGARRY (14), LOCHIEL, Book 70

Show full description



News

MGCS Bulletin 2018-04 OnLand Application Release (http://help.onland.ca/wp-content/uploads/2018-04-OnLand-Bulletin-1.pdf#new_tab)

All News and Announcements > (https://help.onland.ca/en/news)

Search Hours (EST)

Monday through Thursday - 4 a.m. to 12 a.m. Friday - 4 a.m. to 9 p.m. Striuted Bearch Hootiper (EST)

Sunday - 9 a.m., to 9 p.m., Monday through Friday - 8 a.m. to 8 p.m.

https://www.onland.ca/ui/14/books/48821/viewer/574103817?page=102

₩ (0 Items) (/ui/cart) Login / Register Support • Français

ONLAND (/ui/) Property (/ui/property)

Documents (/ui/documents)

Writs

Historical Books (/ui/books) Menu

Historical Books

Land Registry Office
GLENGARRY (LRO 14)
Change

(?) Help on this page

Abstract/Parcel Register Book

LOG BARN

Return to Search Results

GLENGARRY (14), LOCHIEL, Book 70

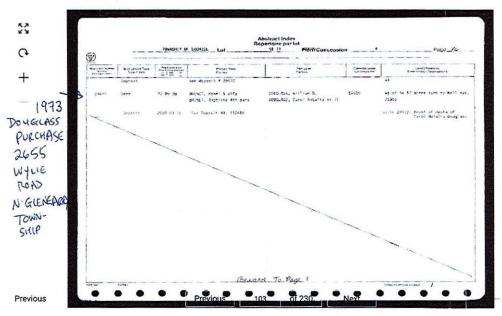
CONCESSION 4

INFO P92

Access to the second of the second second

Abstract/Parcel Register Book, GLENGARRY (14), LOCHIEL, Book 70

Show full description



News

December 11, 2018


MGCS Bulletin 2018-04 OnLand Application Release (http://help.onland.ca/wp-content/uploads/2018-04-OnLand-Bulletin-1.pdf#new_tab)

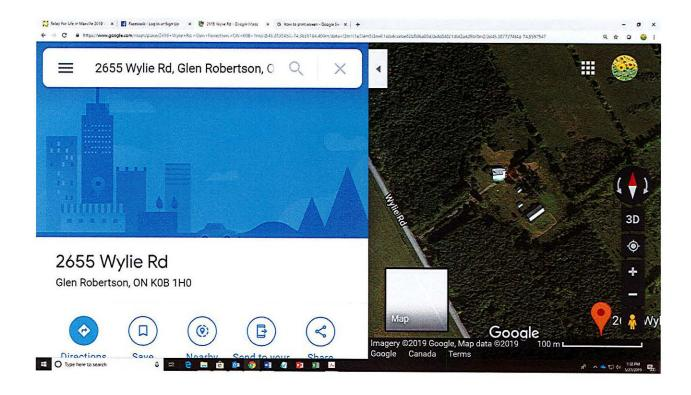
All News and Announcements > (https://help.onland.ca/en/news)

Search Hours (EST)

Monday through Thursday - 4 a.m. to 12 a.m. Friday - 4 a.m. to 9 p.m.
Stritist-Se Brach Hobipsr(EST)
Sunday - 9 a.m. to 9 p.m.
Monday through Friday - 8 a.m. to 8 p.m.

Douglass Property W1/2 of the S1/2 Lot 13 Con 4 Lochiel Twp, Glengarry






CORPORATION OF THE TOWNSHIP OF NORTH GLENGARRY

| RESOLUTION # | | DATE: D | ec 10, 2019 |
|---|-------------------|------------------|------------------------------|
| MOVED BY: | | | |
| SECONDED BY: | | | |
| THAT Council receives Staff Report | t No. CS 2019-18 | 3; and | |
| THAT Council directs staff to add Ontario, as recommended by the Arts as a non-designated property of cultu | s, Culture and He | eritage Committe | e, to the Municipal Register |
| Carried | Defeated | Deferred | |
| | MAYO | R / DEPUTY M | AYOR |
| Deputy Mayor: Carma Williams Councillor: Jacques Massie Councillor: Brenda Noble Councillor: Jeff Manley Councillor: Michel Depratto Councillor: Johanne Wensink Mayor: Jamie MacDonald | | YEA | NEA |

Section 6 Item d



STAFF REPORT TO COUNCIL

Report No: CS-2019-18

June 10, 2019

From: Anne Leduc - Director of Community Services

RE: Listing of the non-designated property located at 72 Kenyon Street West,

Alexandria on the Municipal Register

Recommended Motion:

THAT Council receives Staff Report No. CS 2019-18; and

THAT Council directs staff to add the property located at 72 Kenyon Street West, Alexandria Ontario, as recommended by the Arts, Culture and Heritage Committee, to the Municipal Register as a non-designated property of cultural heritage value and/or interest.

Background / Analysis:

The Arts, Culture and Heritage Committee has received a request from the owner of the property located at 72 Kenyon Street West, Alexandria to list this non-designated property on the Township's Municipal Register.

The Township's Community Improvement Plan (CIP), pursuant to Phase III: Commercial fringe areas, Industrial zones, and identified buildings of significant heritage interest, came into force on January 1, 2019. The goal of Phase III is to beautify the commercial fringe areas that service the Township, to encourage the physical enhancement of the industrial park, and to preserve and restore residential and non-residential buildings that have been identified in the North Glengarry Heritage Register as being of important heritage significance to the region.

Owners of properties such as the one located at 72 Kenyon Street West, Alexandria, can elect to undergo an evaluation process overseen by the Arts, Culture and Heritage Committee, that will assess if their property meets the criteria to be listed on the Municipal Register.

Acceptance for listing would in turn allow the property owner to apply for CIP funding. Listing the property on the Municipal Register does not automatically guarantee access to CIP funding. As per all requests to the CIP program, applicants must meet all program requirements, including an evaluation by the Arts, Culture and Heritage

Committee who will in turn recommend (or not) that Council approves funding for the property.

After review of the Request for Listing Form for 72 Kenyon Street West, Alexandria, the Arts, Culture and Heritage Committee recommends that Council approves the listing of 72 Kenyon Street West, Alexandria, as a non-designated property on the Township's Municipal Register.

Alternatives:

Option 1 – Recommended – That Council approves the listing of the property as a non-designated property on the Municipal Register.

Or

Option 2 – Not recommended – That Council not approve the listing of this property on the Municipal Register.

Financial Implications:

There are no costs associated with the listing of non-designated properties on the Township's Municipal Register.

Attachments & Relevant Legislation:

Request for Listing Form - 72 Kenyon Street West, Alexandria

Others consulted:

Signed by Sarah Huskinson - CAO/ Clerk



Request for Listing

Municipal Heritage Register

| Applicant Information | | | | |
|--|------------------------------|--|-------------------------|--|
| Last name | First name | First name | | |
| Lajoie | Jacques | Jacques | | |
| Street address 29 Bishop street North | Unit number | Lot/Concession | | |
| Municipality | Province | | Postal code | |
| Alexandria | Ontario | A CONTRACTOR OF THE PROPERTY O | | |
| Telephone number | Cell number | | | |
| 613-525-4159 | 613-296 | 613-296-8808 | | |
| E-mail | | *************************************** | | |
| lajoie.j8@gmail.com | | | | |
| | | | | |
| Property Information | | | | |
| Building/Site name | Roll number (as | per tax bill) | | |
| Morrison | | | | |
| Civic address | Unit number | Lot/Concession | | |
| 72 Kenyon street West | | | | |
| Municipality | Province | | Postal code | |
| Alexandria | Ontario | | K0C 1A0 | |
| Site Type | | | | |
| ☐ Commercial ☑ Mixed-I | Use (Commercial & Residentia | ol) 🗆 Commun | ity/Museum | |
| ☑ Residential ☐ Ecclesia | estical | ☐ Agricultu | ral | |
| | | | | |
| Heritage Value Checklist | HIRITAGE CONTRACTOR | | 1999 | |
| 1. <u>Age:</u> | If known, please | specify the construc | ction date: | |
| ☑ Was built before the 1940s | | • | | |
| 2. <u>Visually apparent features:</u> | If known, please | If known, please specify the name(s) of associated architects/builders: | | |
| ☑ Contains historical materials and cladding | architects/build | | | |
| ☐ Contains historical architectural elements | | | | |
| ☐ Contains other period identifying features | | | | |
| 3. Historical importance to community: | Please specify th | Please specify the associated theme, event, belief, person, | | |
| ☑ Associated with a theme, event, belief, | | ation, institution, or | area, where applicable: | |
| person, activity, organization, or institution | | | | |
| ☐ Defines, maintains, or supports the charact | ter | | | |
| of an area | | | | |

| Visual Description (including information on style, major exterior features, environment, and condition) |
|--|
| Single detached home |
| enigie delacried nome |
| |
| |
| · · |
| |
| |
| |
| Brief Historical Summary (additional supporting documents can be attached to this form) |
| Donald A MacDonald land |
| |
| |
| |
| |
| |
| |
| |
| |
| |
| |
| Character-defining Features (include any historical material, cladding, or architectural elements) |
| |
| Single detached home built in 1888, stone foundation, post framing, cedar beams, |
| hardwood flooring |
| |
| |
| |
| |
| Modifications to the Property |
| Complete renovation of home, remove all interior wall finish, ceiling finish, insulate walls, |
| dig basement to accomodate heating appliances, drain water High Ground Water Table, complete re-installation of plumbing and electrical utilities, |
| remove existing siding and bring to existing building construction, replace entrance doors |
| and windows , landscaping |
| |
| |
| |
| |


Please attach additional information to this form, including an indication of geographic location (e.g. maps, aerial photography), historical photographs, current photographs, and any other relevant historical information.

72 Kenyon Street West, Alexandria

Photos of the property









Copy of the deed from the Land Registry Office

| TOWN OF ALEXANDRIA Lot 11 Plan/Concession 5 | | | | | Certified true copy of abstract index exceptions of the december of the sections of the section of the sections of the sections of the sections of the section | | |
|---|--------------------------------|--|--|---|--|----------------------------------|------------|
| Regarding famous Hundra Correposation | Instrument Type Type d'acte | Part of part of the control of the c | Parties from Parties | Panies to Parties | Consideration Contrepartie | Land/Remark Bien-fonds/Observ | |
| 112. | Grant | 1855 10 02 | NACDONALD, Hn. D.A. | ALLEN, Almer A | \$700.00 | All | |
| 335 | Deed | 1888 04 27 | ALLEN, Almer A. 4 wife | MACDONALD, Mr. D.A. | \$525.00 | All | |
| 3617 | Grant. | 1921 05 31 | HINSEN, Negaret MCDREN, Catherine Ide MCDINUD, Anile A.G.F. MNDLIGUD, John Arges | MACDONALD, Donald A | | ALL | |
| 3605 | Doed | 1921 05 331 | A.G.F. & Engenie MACDONALD MACDONALD, Donald A MCCARTHY, Catherine Ida | MACDONALD, A.G.F. & Gife | | All | |
| 3609 | Doct! | 1921 05 31 | MACDONALD, Bonald A. | MACDONALD, A.G.F. | \$1,500. | All | |
| 1903 | Desert | 1937 04 23 | MACDONALD, Donald Alexander & wife | MACDONALD, Alexander George Fraser | \$1.00 | ALL | |
| 5019 | Deed | 1939 06 26 | MACDONALD, Alexander George Fraser | SADOURIN, Joseph George | \$800. | ALL | |
| 5021 | Deed | 1939 06 26 | SABOURIN, Joseph George & wife | SAROURIN, Juliette | 4300. | All | |
| 5006 (11) | Plan | 61 02 27 | Dept. of Highways | Transfer of Highway -Town of Alex. | | OL. | |
| 20686 | Deed | 70 05 04 | SABOURIN. Jul Lotto | QUESNEL, Lawrence QUESNEL, Theresa as JT | \$9,000. | All save 4 except easterly 6' | t the most |
| 28530 | Deed | 73 10 17 | HURTUHISE, George & wife | QUENNEVILLE, Jeannine | \$1.00 | Part. | |
| 25531 | Deed | 73 09 27 | SABCURIN, J.L. Ovila 4 wife | QUENNEVILLE Jeannine | \$1.00 | Part | |
| 23532 | Deed | 73 10 17 | mumberse, Gilles | QUENNEVILLE. Jesunday | \$1,00 | Part | |
| 25833 | Doct | 73 10 17 | DE CARUFEL, Yvonne | QUENNEVILLE. Jeanning | \$1.00 | Part. | |
| 28534 | Descel | 73 10 17 | SAXION, Adortilla | QUENNEVILLE, Jeannine | \$1.00 | Part | |
| 28835 | Doort | 73 10 17 | THOMPSON, Mariotte | QUENNEVILLE Journaline | \$1.00 | Part | |
| 25537 | Deed | 73 10 17 | QUENNEVILLE, Jeannine | BOUCHARD, Rosaire | 511.800. | Part | |
| 55577 | Grant | 84 04 25 | QUESNEL. Thereas | BUCHARME, Engene BUCHARME, Cynthin as JF | \$32,000. | as In 20086 | |
| 69519 | New C | 57 07 30 | DICHARD, Engine DICHARDI, Cynthia | The Bank of Nova Scotia | 532.051.37 | in \$8577 | |
| B6706 | Transfer | 92 01 30 | DUCHARME, Eugene DUCHARME, Cynthia | DUCHARME, Eugene | \$2.00 | as in 58577 | |

- The first time this property was sold was on October 2, 1885 when the Hn. D.A. MacDonald sold the property to Almer A. Allen for \$700.
- According to the "Dictionary of Glengarry Biography", written by Royce MacGillivray and printed by the Glengarry Historical Society (pg. 291)., Hn. D.A. MacDonald appears to be a reference to the Honourable D.A. MacDonald. According to this reference, "At one of the 19th-century GC's most memorable celebrations, the great ball and supper held in Alexandria, 1857, on the completion of the Hon. D.A. MacDonald's steam mill.."
- On Page 292, the Honourable Donald Alexander MacDonald (Born February 17, 1872 and Died on June 10, 1896) is listed as a businessman and political figure who went by "D.A."
- "He was educated at Bishop MacDonell's college at St. Raphael's and at the Williamstown grammar school. He was engaged early in life in the construction of the Beauharnois Canal in Quebec. In 1844, he settled in Alexandria and there, over the years he operated a variety of businesses, including a gristmill, sawmill, general store and ashery, and for a time, a bank, or at least the Ontario Bank, Alexandria's first bank, was allowed to operate out of an office at the back of his store. He bought Lot 38, 2nd Concession of Lochiel Township, in 1844 and in 1857 he bought part of Lot 37 in that concession. The former lot had been Clergy Reserve land granted in 1831 to Bishop MACDONELL, and the latter lot was originally part of the UEL grant to "Spanish John" MACDONELL, and they now formed the townsite of Alexandria which therefore grew up substantially on land Macdonald owned. Starting with a building already in existence there, he built "Garry Fen" as his residence in Alexandria: not a mansion, but a comfortable house which has been a landmark of Alexandria.... D.A. MacDonald was elected in 1857 to represent GC in the legislature of the province of Canada and served till 1867, being re-elected in 1861 and 1863. He strongly opposed Confederation, but once in the new system was in place, he worked with it loyally. At Confederation, he was elected MP for GC by acclamation in 1867 and he continued as MP until 1875, being re-elected in 1872, 1873 and 1874. He served from 1873 -1875 at Postmaster General in the administration of Alexander Mackenzie.

ing the optimistic newspaper report just cited, ing the optimistic newspaper report has a second problems in the lumber business ended his GC farming, just as cash from the lumber business-unless the initial cash was from railway contracting after all-made it possible in the first

place.
D. A. (Big Dan) McDonald left GC, and nothing has been discovered about his final years. Recent enquiries showed that some people still remembered his role as a farmer but that it was believed there were no local relatives.

Holstein 3, 5, 40 (QF) and sources as stated above

MACDONALD, DONALD ALEXANDER (17 Feb. 1817-10 June 1896), businessman, political figure. (Hon. D. A. Macdonald, the miller, the governor, "Donald Sandfield," D. A. Macdonald (Sandfield)) (Clarence OSTROM says he was commonly known as "D. A." It is surprising that Clarence OSTROM also states that he spelled his name McDonald, and it is unlikely that Ostrom would have made this mistake if he had not had some evidence for it.) Born at St. Raphael's, GC. Parents: Alexander Macdonald and his wife Nancy Macdonald. He was the second youngest of the "Sandfield" brothers, brother of Alexander F., John Sandfield and Ranald S. MACDONALD.

He was educated at Bishop Macdonell's college at St. Raphael's, and at the Williamstown grammar school. He was engaged early in life in the construction of the Illinois Canal, then was a contractor on building the Beauharnois Canal in Quebec. In 1844, he settled in Alexandria, and there over the years he operated a variety of businesses, including a gristmill, sawmill, general store and ashery, and for a time, a bank, or at least the Ontario Bank, Alexandria's first bank, was allowed to operate out of an office at the back of his store. He bought Lot 38, 2nd Concession of Lochiel Township, in 1844, and in 1857 he bought part of Lot 37 in that concession. The former lot had been Clergy Reserve land granted in 1831 to Bishop MACDONELL, and the latter lot was originally part of the UEL grant to "Spanish John" MACDONELL, and they now formed the townsite of Alexandria, which therefore grew up substantially on land Macdonald owned. Starting with a building already in existence there, he built "Garry Fen" as his residence in Alexandria: not a mansion, but a comfortable house which has long been a landmark in Alexandria. Among his other enterprises, Macdonald also operated a general store at Lancaster. While at Alexandria, he had an important contract in the mid-1850s on building an aqueduct for the Montreal waterworks. The Montreal Pilot of 25 May 1855 reported, "We

understand that 500 laborers and mechanics and mechanics and mechanics and mechanics are manifested by Messrs. D. A. MacDonals understand that by Messrs. D. A. MacDonald a now employed by Messrs. D. MacDonald a now employed by MacDonald and MacDonald and Co., on the line of the Aqueduct of the Monad and Co., on the line of the writer thought that was water Works." The writer thought that was core, and the extensive machinery was Water Wolfes.

Water water such a force, and the extensive machinery used should be completed this season used. such a force, and the completed this season in the work should be completed this season in the work should be completed this season in the work should be shared with the work should 1850s, too, he shared with middle of the 1850s, too, he shared with a middle of the Sandfield MACDONALD brothers John Sandfield MACDONALD brothers John Brothers John Brothers Holling Brothers Ranald MACDONALD the contract for building Ranald Trunk Railway across GC. Ranald MACCOOK Railway across GC, building the Grand Trunk Railway across GC, between Montreal and a point near Cornwall.

In prom

conn

and 1

June becz

late

mas

ear

exe

twe

dir

de de fc

He was married (1) on 8 Jan. 1844 to Marga ret Josephine MacDonell, whose father Duncan McDonell was a lumber merchant and had a store at St. Andrew's West. She died in the year of her marriage, 1844, and (2) on 10 Jan. 1846 at of her marriage, to Catherine Grant Fraser (b. 13 Sept. 1821; d. at Alexandria 9 Oct. 1865), whose father was Col. Alexander FRASER of Fraserfield Four young sons of this second marriage died of diphtheria, 1863-1865, predeceasing their mother. She was survived by one son and four

Though a Roman Catholic, in 1854 he became involved in an acrimonious dispute with the priest at Alexandria, Fr John McLachlan on the question of separate schools, which Macdonald opposed. This dispute did not become part of the published historical record in books and an "accepted" part of the GC story until the publication of Bruce W. Hodgins' life of Sandfield Macdonald in 1971. (See also A. LANGCAKE)

D. A. Macdonald was elected in 1857 to represent GC in the legislature of the Province of Canada and served till 1867, being re-elected in 1861 and 1863. He strongly opposed Confederation, but once the new system was in place, he worked with it loyally. At Confederation, he was elected MP for GC by acclamation in 1867, and he continued as MP till 1875, being re-elected in 1872, 1873 and 1874. He served from 7 Nov. 1873 to 17 May 1875 as postmaster general in the administration of Alexander Mackenzie. Rather strangely, he is the only GC native ever to serve in the federal cabinet. In 1875, leaving the cabinet and Parliament, he became lieutenantgovernor of Ontario. He served in that position from 18 May 1875 to 30 June 1880.


The Scottish journalist Alexander MACKEN-ZIE in his tour of 1879 called on Macdonald at Government House, Toronto, and found him "exceedingly pleasant and affable, and quite able and willing to converse with me in Gaelic as well as in English....He is a tall, good-looking man. with a fine open countenance, most unassuming.

and agreeable in manner ... "

Geographic Location

Plan 5, Part of Lot 11, Alexandria

72 KENYON ST W



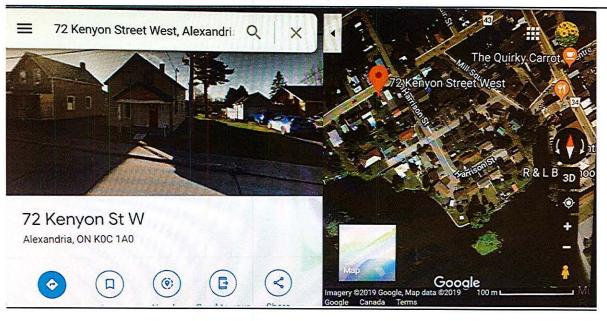
Property Details

| RolNumber | 01 11 018 000 779 00 | |
|-------------------|---|-----|
| Address | 72 KENYON ST W | |
| Municipality | North Giengarry | |
| logal | PLAN 5 PT LOT 11 | |
| Owner Name | MORRISON NOLAN | |
| Prop Code | 301 - Single family detached (not on water) | |
| Zoning | R) | |
| Is Serviced | Y | |
| Site Area | 7,841 (sq ft) | |
| Site Access | Y - Year Round Road Access | |
| Frontage | 60 ft. | |
| Depth | 132 ft. | |
| Dest CVA | 69,000 | - " |
| Tenant Tax Liable | N | |
| Farm Operation | n/a | |

| Mailing Address | | | |
|-----------------|--|--|--|
| 3886 7E RANG | | | |
| DALHOUSIE QC | | | |
| JOP 1GO | | | |

Map data ©2019 Google

The information contained on this record (the "Information") is provided "as is" by the Municipal Property Assessment Corporation ("MPAC") to the municipality or school board (the "Institution"). The Institution assumes all risks and liabilities from the use of the Information, and may only use the Information for planning purposes or the Issuing of tax bills in accordance with the Municipal License Agreement and applicable Product Use Sheets entered into by MPAC and the Institution.



CORPORATION OF THE TOWNSHIP OF NORTH GLENGARRY

| | DATE: June 10, 2019 | | |
|--------------------|-----------------------------------|--|---|
| . | | | |
| | | | |
| of North Glenga | rry adopt the Zor | ing Amendme | nt by-law |
| rst, second, third | time and enacted | in Open Cour | cil this |
| Defeated | Deferred | | |
| MAYO | R / DEPUTY M | AYOR | |
| | YEA | NEA | |
| • | of North Glengarst, second, third | of North Glengarry adopt the Zonest, second, third time and enacted Defeated Deferred MAYOR / DEPUTY M | of North Glengarry adopt the Zoning Amendme rst, second, third time and enacted in Open Coun Defeated Deferred MAYOR / DEPUTY MAYOR |

Section 6 Item e



STAFF REPORT TO COUNCIL

Report No: BP-2019-02

June 10, 2019

From: Kasia Olszewska – Planning Department

RE: ZONING AMENDMENT Z-01-2019

LOCATION - 21695 LAGGAN-GLENELG ROAD, DALKEITH

OWNER - WILKO FINGER

Recommended Motion: That the Council of the Township of North Glengarry adopt Zoning By-Law # Z-01-2019.

Background / Analysis: An application for a zoning amendment request was presented to the Planning Committee on Monday, May 27th/2019. It was recommended that the application be forwarded to the Council of The Township of North Glengarry for further consideration and approval. As per the planning resolution of May 27th/ 2019, the application is being presented to Council this evening for adoption.

Alternatives: Option #1 That Council adopt the by-law as presented

OR

Option #2 Council does not adopt the by-law

Financial Implications: No financial implications to the Township

Attachments & Relevant Legislation:

- By-Law Z-01-2019
- Planning staff report of May 27th/2019
- Resolution from May 27th/2019

Others consulted:

Signed by Sarah Huskinson - CAO/Clerk

THE CORPORATION OF THE TOWNSHIP OF NORTH GLENGARRY BY-LAW NO. Z-01-2019

BEING A BY-LAW TO AMEND ZONING BY-LAW NO. 39-2000

WHEREAS By-Law No. 39-2000 regulates the use of land and erection of buildings and structures within the Township of North Glengarry, County of SD & G;

AND WHEREAS the Council of the Corporation of the Township of North Glengarry deems it advisable to amend By-Law 39-2000 as hereinafter set forth;

NOW THEREFORE the Council of the Corporation of the Township of North Glengarry enacts as follows:

- 1. Not withstanding the provisions of Section 11.2 to the contrary, on the lands described as being Concession 7 Part of Lot 13 (21695 Laggan-Glenelg Road) Dalkeith, Township of North Glengarry zoned General Agricultural Special Exception 176 (AG-176) and General Agricultural Special Exception 177 (AG-177) on Schedule "A" attached hereto, the following provisions shall apply:
 - i) AG-176 Special Exception: No agricultural uses shall be permitted on the severed lands, to acknowledge the minimum required interior side yard width from the required 6 meters to the proposed 0.3 meters, permit an accessory building taller than 5m in height, and recognize the existing barn as an accessory building and not a livestock facility.
 - ii) AG-177 Special Exception: No residential development shall be permitted on the retained portion and to acknowledge the shortage of minimum required frontage from the required 200 meters to the proposed 91.74 meters.
- 2. That Schedule "B" of By-Law 39-2000 is hereby amended by changing the AG zone Symbol of the lands to "AG-176 and AG-177" on the Schedule "A" hereto.
- 3. That Schedule "A" attached hereto is hereby made fully part of the By-Law.

This By-Law shall come into effect on the date of passing hereof subject to the provisions of the Planning Act.

| READ a first, second, third time and enacted in Open Council, this 10th day of June, 2019. | | | | | |
|---|--|--|--|--|--|
| CAO/Clerk/Deputy Clerk | Mayor/Deputy Mayor | | | | |
| I, hereby certify that the forgoing is a t Council of the Township of North Gle | rue copy of By-Law No. Z-01-2019, duly adopted by the ngarry, on the 10th day of June, 2019. | | | | |
| Date Certified | Clerk / Deputy Clerk | | | | |

SCHEDULE "A" TO BY-LAW NUMBER Z-01-2019

Legend Subject Property Zone Change to "AG-176 and AG-177"



Concession 7 Part of Lot 13 Township of North Glengarry United Counties of Stormont, Dundas & Glengarry

This is Schedule "A" to By-Law Z-01-2019 Passed this 10th day of June, 2019

| Mayor/Deputy Mayor | |
|------------------------|--|
| | |
| | |
| CAO/Clerk/Deputy Clerk | |

CORPORATION OF THE TOWNSHIP OF NORTH GLENGARRY

DATE: May 27th, 2019

| RESOLUTION # | | | |
|---|--|-------------------------|------------|
| MOVED BY: BROWN BLOOM | | | |
| SECONDED BY: | with the same of t | | |
| That the Planning Committee recor Z-01-2019 and that the application North Glengarry for further consider | n be forwarded | to the Council of The T | |
| Carried | Defeated ——— | Deferred ——— | |
| | | MAYOR / DEP | PUTY MAYOR |
| | | YEA | NEA |
| Deputy Mayor: Carma Williams Councillor: Brenda Noble Councillor: Jacques Massie Councillor: Jeff Manley Councillor: Johanne Wensink Councillor: Michel Depratto Mayor: Jamie MacDonald | | | |

Section 4

TOWNSHIP OF NORTH GLENGARRY STAFF REPORT PLANNING COMMITTEE MEETING

Date: May 27th, 2019

To: Planning Committee Members

From: Chantal Lapierre – Planning Department

Sarah Huskinson - CAO/Clerk

Re: Zoning Amendment Z-01-2019 - Reconvene from February 11th/2019

Owner: Wilko Finger

Property Location: CON 7 PART LOT 13 (21695 Laggan-Glenelg Rd., Dalkeith)

Official Plan designation: Mixed

Zoning designation: General Agricultural (AG) & Flood Plain (FP)

Purpose of application: Is to re-zone both the severed and retained portion subject to Consent Application B-93/18. Whereas the severed portion is to be re-zoned from Agricultural (AG) to Agricultural Special Exception 176 (AG-176) to;

- prohibit agricultural uses;
- recognize the existing barn as an accessory building and not a livestock facility and permit an accessory building taller than 5m in height and;
- permit a 0.3m setback from the interior side yard.

AND, the retained lot is to be re-zoned from Agricultural (AG) to Agricultural Special Exception 177 (AG-177) to;

- prohibit residential development and;

- acknowledge the shortage of minimum required frontage from the required 200 meters to the proposed 91.74 meters.

Discussion: This office had presented this request from Mr. Wilko Finger during the February 11th public meeting which at that time it was decided to defer the application until the applicant was able to prove the exact distance from the barn to the interior side yard property line. Upon further review, it was determined that the applicant also required additional relief from our Municipal Zoning By-Law which indicates a shortage from the interior side yard setback from the required 12 meters to the proposed 0.3 meters and also to re zone the property in accordance with the conditions imposed on his severance application. The property in question consists of 99 acres of Agricultural Designated land. The applicant received conditional approval from the Counties of SD&G on December 19th 2018, to sever off 3.55 acres of land deemed surplus to the needs of the farm.

As per the Provincial Policy Statement 2014, lot creation in prime agricultural areas is discouraged and may only be permitted in certain circumstances. A residence surplus to a farming operation is the most common reason and is applicable to this application provided that:

- The new lot will be limited to a minimum size needed to accommodate the use and appropriate sewage and water services

AND

- The planning authority ensures that new residential dwellings are prohibited on any remnant parcel or farmland created by the severance.

Recommendation: It is the recommendation of the planning department that the application Z-01-2019 be forwarded to the Council of the Township of North Glengarry for further consideration and approval.

CORPORATION OF THE TOWNSHIP OF NORTH GLENGARRY

| RESOLUT | ION # | | DATE: | June 10, 2019 | |
|--|--|---------------------------------------|----------------------|-----------------|------------|
| MOVED B | Y: | **** | | | |
| SECONDE | D BY: | · · · · · · · · · · · · · · · · · · · | | | |
| THAT the C Z-04-2019; | Council of the Town and | ship of North Gl | engarry adopt the Z | oning Amendme | ent by-law |
| That By-law 10 day of Ju | 7 Z-04-2019 be read une, 2019. | l a first, second, t | hird time and enacto | ed in Open Cour | icil this |
| | Carried | Defeated | Deferre | e d - | |
| | | MA | YOR / DEPUTY | MAYOR | |
| Councillor: Councillor: Councillor: Councillor: | yor: Carma Willian Jacques Massie Brenda Noble Jeff Manley Michel Depratto Johanne Wensink | ms | YEA | NEA | |
| | nie MacDonald | | | | |

Section 6 Item f



STAFF REPORT TO COUNCIL

Report No: BP-2019-10

June 10, 2019

From: Kasia Olszewska – Planning Department

RE: ZONING AMENDMENT Z-04-2019

LOCATION - 18331 Kenyon Concession Road 8, DUNVEGAN

OWNER - 1945154 ONTARIO INC.

Recommended Motion: That the Council of the Township of North Glengarry adopt Zoning By-Law # Z-04-2019.

Background / Analysis: An application for a zoning amendment request was presented to the Planning Committee on Monday, May 27th/2019. It was recommended that the application be forwarded to the Council of The Township of North Glengarry for further consideration and approval. As per the planning resolution of May 27th/ 2019, the application is being presented to Council this evening for adoption.

Alternatives: Option #1 That Council adopt the by-law as presented

OR

Option #2 Council does not adopt the by-law

Financial Implications: No financial implications to the Township

Attachments & Relevant Legislation:

- By-Law Z-04-2019
- Planning staff report of May 27th/2019
- Resolution of May 27th/2019

Others consulted:

Signed by Sarah Huskinson – CAO/Clerk

THE CORPORATION OF THE TOWNSHIP OF NORTH GLENGARRY BY-LAW NO. Z-04-2019

BEING A BY-LAW TO AMEND ZONING BY-LAW NO. 39-2000

WHEREAS By-Law No. 39-2000 regulates the use of land and erection of buildings and structures within the Township of North Glengarry, County of SD&G;

AND WHEREAS the Council of the Corporation of the Township of North Glengarry deems it advisable to amend By-Law 39-2000 as hereinafter set forth;

NOW THEREFORE the Council of the Corporation of the Township of North Glengarry enacts as follows:

- 1. Not withstanding the provisions of Section 11.2 to the contrary, on the lands described as being Concession 19 IL Part Lots 3, 4 (18331 Kenyon Concession Road 8), Township of North Glengarry zoned General Agricultural Special Exception 178 (AG-178) and General Agricultural Special Exception 179 (AG-179) on Schedule "A" attached hereto, the following provisions shall apply:
 - i) AG-178 Special Exception: to prohibit agricultural uses on the severed land, to acknowledge the shortage of minimum required rear yard setback from the required 15 meters to the proposed 7 meters.
 - ii) AG-179 Special Exception: to prohibit residential development on the retained lands, to acknowledge the shortage of minimum required interior side yard setback from the required 12 meters to the proposed 6.4 meters, and to permit the continued operation of a commercial cabinet manufacturing facility as per the permitted uses listed in the existing AG-114 zoning.
- 2. That Schedule "A" of By-Law 39-2000 is hereby amended by changing the "AG-114" Zone Symbol on the severed lands to "AG-178" on the Schedule "A" hereto.
- 3. That Schedule "A" of By-Law 39-2000 is hereby amended by changing the "AG-114" Zone Symbol on the retained lands to "AG-179" on the Schedule "A" hereto.
- 4. That Schedule "A" attached hereto is hereby made fully part of the By-Law.

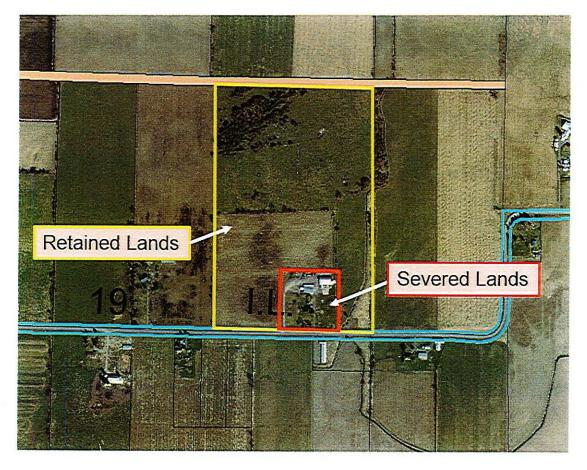
This By-Law shall come into effect on the date of passing hereof subject to the provisions of the Planning Act.

READ a first, second, third time and enacted in Open Council, this 10th day of June, 2019.

| CAO/Clerk/Deputy Clerk | Mayor/Deputy Mayor |
|--|--|
| I, hereby certify that the forgoing is a t Council of the Township of North Gle | rue copy of By-Law No. Z-04-2019, duly adopted by the ngarry, on the 10 th day of June, 2019. |
| Date Certified | Clerk / Deputy Clerk |

SCHEDULE "A" TO BY-LAW NUMBER Z-04-2019

Legend Subject Property Zone Change to "AG-178 and AG-179"



CON 19 IL PART LOTS 3, 4 Township of North Glengarry United Counties of Stormont, Dundas & Glengarry

This is Schedule "A" to By-Law Z-04-2019 Passed this 10^{th} day of June, 2019

| Mayor/Deputy Mayor | |
|------------------------|--|
| | |
| | |
| CAO/Clerk/Deputy Clerk | |

CORPORATION OF THE TOWNSHIP OF NORTH GLENGARRY

DATE: May 27th, 2019

| RESOLUTION # | | | |
|---|-------------------|-------------------------|-------------------|
| MOVED BY: | } | | |
| SECONDED BY: | | | |
| That the Planning Committee reco Z-04-2019 and that the applicatio North Glengarry for further consid | on be forwarded t | to the Council of The T | nt `ownship of |
| Carried | Defeated | Deferred | |
| <u></u> | | | |
| | | MAYOR / DEP | PUTY MAYOR |
| | | YEA | NEA |
| Deputy Mayor: Carma Williams Councillor: Brenda Noble Councillor: Jacques Massie Councillor: Jeff Manley Councillor: Johanne Wensink Councillor: Michel Depratto Mayor: Jamie MacDonald | | | |
| | | | |

TOWNSHIP OF NORTH GLENGARRY STAFF REPORT PLANNING COMMITTEE MEETING

| Date: | May 27th, 2019 |
|-------|---|
| То: | Planning Committee Members |
| From: | Jacob Rheaume - Director of Building, By-law and Planning |
| | Sarah Huskinson - CAO/Clerk |

Re: Zoning Amendment Z-04-2019

Owner: 1945154 ONT INC.

Property Location: CON 19 IL PART LOT 3, 4 (18331 Kenyon Concession Road 8)

Official Plan designation: Mixed

Zoning designation: Agricultural Special Exception (AG-114)

Purpose of application: Is to re-zone both the severed and retained portion subject to Consent Application B-17/19.

Whereas the retained portion is to be re-zoned from Agricultural-Special Exception (AG-114) to Agricultural-Special Exception (AG-179);

- to prohibit residential development;
- to acknowledge the shortage of minimum required interior side yard setback from the required 12 meters to the proposed 6.4 meters and;
- to permit the operation of a commercial cabinet manufacturing facility in addition to the permitted uses listed in the Agricultural designation (existing exception AG-114).

And whereas the severed portion is to be re-zoned from Agricultural-Special Exception (AG-114) to Agricultural-Special Exception (AG-178) to;

- to prohibit agricultural uses and;

- acknowledge the shortage of minimum required rear yard setback from the required 15 meters to the proposed 7 meters.

Discussion: This office has received a request from 1945154 ONT INC. to re-zone a property in accordance with the conditions imposed on severance application B-17/19. The property in question consists of approximately 55 acres of Agricultural Designated land. It has a single family dwelling unit and 2 larger buildings used for the operation of a commercial cabinet manufacturing facility.

The applicant received conditional approval from the Counties of SD&G (B-17/19) on Monday, April 15, 2019, to sever off 2.48 acres of land deemed surplus to the needs of the farm lands/commercial cabinet manufacturing facility. 52.67 acres would be retained for the commercial cabinet manufacturing facility along with the farm land.

One of the conditions of the Counties of SD&G Consent Application (B-17/19 – Condition No.2) is that the owner obtains a Zoning Amendment, as per Provincial Policy Statement 2014 for a lot creation in an agricultural area and to acknowledge the deficiencies for the minimum setbacks required in the Zoning By-law.

Another condition of the Counties of SD&G Consent Application (B-17/19 – Condition No.5) is that the owner/applicant is to install a septic system on the severed portion. The current septic system serves both the single family dwelling and the commercial cabinet manufacturing facility. As per applicable law, a septic system serving a single family dwelling unit should be located on the same parcel of land, and should be compliant with Ontario Building Code. The applicant has already applied for a new septic system and it was approved by the Township of North Glengarry Building Department.

Other conditions of the Counties of SD&G Consent Application (B-17/19 – Condition No.6 & 7) is that the owner/applicant is to install a new well to serve the single family dwelling unit on the severed portion and to create and register a easement on the severed portion for the existing well, located across the road, which would serve the commercial cabinet manufacturing facility on the retained portion. The owner/applicant will instead dig a new well on the retained portion to serve the commercial cabinet manufacturing facility located on the same parcel, and use the existing only for the single family dwelling unit so that no easement is required.

As per the Provincial Policy Statement 2014, lot creation in prime agricultural areas is discouraged and may only be permitted in certain circumstances. A residence surplus to a farming operation is the most common reason and is applicable to this application provided that:

- The new lot will be limited to a minimum size needed to accommodate the use and appropriate sewage and water services

AND

- The planning authority ensures that new residential dwellings are prohibited on any remnant parcel or farmland created by the severance.

Recommendation: It is the recommendation of the planning department that the application Z-04-2019 be forwarded to the Council of the Township of North Glengarry for further consideration and approval.

UNFINISHED

BUSINESS

CONSENT AGENDA

NEW BUSINESS

NOTICE OF MOTION

QUESTION PERIOD

CLOSED SESSION BUSINESS

CORPORATION OF THE TOWNSHIP OF NORTH GLENGARRY

| RESOLUTION # | DATE: June 10, 2019 | | | |
|---|--|-----------------------------------|-------------------|----------|
| MOVED BY: | | _ | | |
| SECONDED BY: | _ | | | |
| Proceed "In Closed Session", | | | | |
| Taxation Discrepancies correction client privilege, including commun closed session under sections 239 And adopt the minutes of the Mun | nications necessary (2)(f) of the <i>Ontar</i> | for that purpose to Municipal Act | they may be disco | ussed in |
| Carried ——— | Defeated | Deferred | | |
| | MAYO | R / DEPUTY M | AYOR | |
| Deputy Mayor: Carma Williams | | YEA | NEA | |
| Councillor: Jacques Massie | | | | |
| Councillor: Brenda Noble | | | · | |
| Councillor: Jeff Manley | | | | |
| Councillor: Michel Depratto | | | | |
| Councillor: Johanne Wensink Mayor: Jamie MacDonald | | | | |
| 1.2mj vi. vanno macionala | | | | |
| Section 12 | | | | |

CORPORATION OF THE TOWNSHIP OF NORTH GLENGARRY

DATE: June 10, 2019

| MOVED BY: | | | | |
|--|-----------------------|------------------|----------------|------|
| SECONDED BY: | | | | |
| Adopt Minutes of "In Camera" | Session | | | |
| That the minutes of the Municipadopted as printed. | pal Council "In Camer | a" session meeti | ng May 27, 201 |) be |
| Carried | Defeated | Deferred ——— | | |
| | MAYOR | R / DEPUTY M | AYOR | _ |
| | | YEA | NEA | |
| Deputy Mayor: Carma Willia: Councillor: Jacques Massie Councillor: Brenda Noble Councillor: Jeff Manley Councillor: Michel Depratto Councillor: Johanne Wensink Mayor: Jamie MacDonald | | | | |

Section 12

RESOLUTION # ____

CORPORATION OF THE TOWNSHIP OF NORTH GLENGARRY

| RESOLUTION # | | DATE: | June 10, 2019 |
|--|---------------------|--------------|---------------|
| MOVED BY: | | | |
| SECONDED BY: | | | |
| That we return to the Regular Meet | ing of Council at _ | • | |
| Carried | Defeated | Deferre | I |
| | · | | |
| | MAYO | R / DEPUTY N | IAYOR |
| | | YEA | NEA |
| Deputy Mayor: Carma Williams | | | |
| Councillor: Jacques Massie | | | |
| Councillor: Brenda Noble Councillor: Jeff Manley | | | |
| Councillor: Michel Depratto | | | |
| Councillor: Johanne Wensink | | | |
| Mayor: Jamie MacDonald | | | |
| - | | | |

CONFIRMING BY-LAW

CORPORATION OF THE TOWNSHIP OF NORTH GLENGARRY

| RESOLUTION # | | DATE: June 10, 2019 | | |
|--|--------------------|---|--|--|
| MOVED BY: | | | | |
| SECONDED BY: | <u> </u> | | | |
| That the Council of the Township of | of North Glengarry | receive By-law | 23-2019; and | |
| That Council adopt by-law 23-2019 with by Resolution and that By-law Open Council this 10 day of June, 2 | 23-2019 be read | o adopt, confirm a first, second, th | and ratify matters dealt ird time and enacted in | |
| Carried | Defeated | Deferred | | |
| | | | | |
| | MAYO | R / DEPUTY M | AYOR | |
| Deputy Mayor: Carma Williams | | YEA | NEA | |
| Councillor: Jacques Massie | | | | |
| Councillor: Brenda Noble | | | | |
| Councillor: Jeff Manley | | | | |
| Councillor: Michel Depratto | | | | |
| Councillor: Johanne Wensink | | | | |
| Mayor: Jamie MacDonald | | | | |
| Section 13 Item a | | | | |

RESOLUTION # ____

THE CORPORATION OF THE TOWNSHIP OF NORTH GLENGARRY

BY-LAW 23-2019 FOR THE YEAR 2019

BEING A BY-LAW TO ADOPT, CONFIRM AND RATIFY MATTERS DEALT WITH BY RESOLUTION.

WHEREAS s. 5(3) of the *Municipal Act, 2001*, provides that the powers of municipal corporation are to be exercised by its Council by by-law; and

WHEREAS it is deemed expedient that the proceedings, decisions and votes of the Council of the Corporation of the Township of North Glengarry at this meeting be confirmed and adopted by bylaw;

THEREFORE the Council of the Corporation of the Township of North Glengarry enacts as follows:

- 1. **THAT** the action of the Council at its regular meeting of June 10, 2019 in respect to each motion passed and taken by the Council at its meetings, is hereby adopted, ratified and confirmed, as if each resolution or other action was adopted, ratified and confirmed by its separate by-law; and;
- 2. THAT the Mayor and the proper officers of the Township of North Glengarry are hereby authorized and directed to do all things necessary to give effect to the said action, or to obtain approvals where required, and except where otherwise provided, The Mayor and the Clerk are hereby directed to execute all documents necessary in that behalf and to affix the corporate seal of the Township to all such documents.
- 3. **THAT** if due to the inclusion of a particular resolution or resolutions this By-law would be deemed invalid by a court of competent jurisdiction then Section 1 to this By-law shall be deemed to apply to all motions passed except those that would make this By-law invalid.
- 4. **THAT** where a "Confirming By-law" conflicts with other by-laws the other by-laws shall take precedence. Where a "Confirming By-Law" conflicts with another "Confirming By-law" the most recent by-law shall take precedence.

READ a first, second and third time, passed, signed and sealed in Open Council this 10 day of June, 2019.

| CAO/Clerk / Deputy Clerk | Mayor / Deputy Mayor |
|--|---|
| I, hereby certify that the forgoing is a true Council of the Township of North Glenga | e copy of By-Law No. 23-2019, duly adopted by the arry on the 10 day of June, 2019. |

CAO/Clerk / Deputy Clerk

Date Certified

ADJOURN

CORPORATION OF THE TOWNSHIP OF NORTH GLENGARRY

| RESOLUT | TON # | | DATE: | June 10, 2019 |
|-------------|------------------------------------|---------------------|------------------|---------------|
| MOVED B | Y: | | | |
| SECONDE | D BY: | | | |
| There being | no further business to | discuss, the meetin | ng was adjourned | at |
| | Carried | Defeated | Deferred | |
| | | | | |
| | | | | |
| | | MAYO | R / DEPUTY M. | AYOR |
| | | | YEA | NEA |
| | yor: Carma Williams Jacques Massie | | | |
| | Brenda Noble | | | |
| Councillor: | Jeff Manley | | | |
| | Michel Depratto | | | |
| | Johanne Wensink | | | |
| Mayor: Jar | nie MacDonald | | | |
| | | | | |

Section <u>14</u>